Natural Resources, Agriculture, and Environmental Quality Appropriations Subcommittee

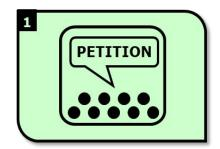
Division of Water Rights

Water Rights Adjudication

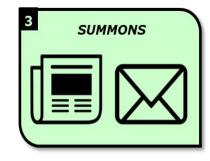
June 13, 2023




The Adjudication Process














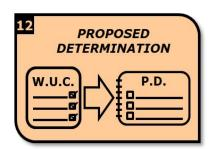












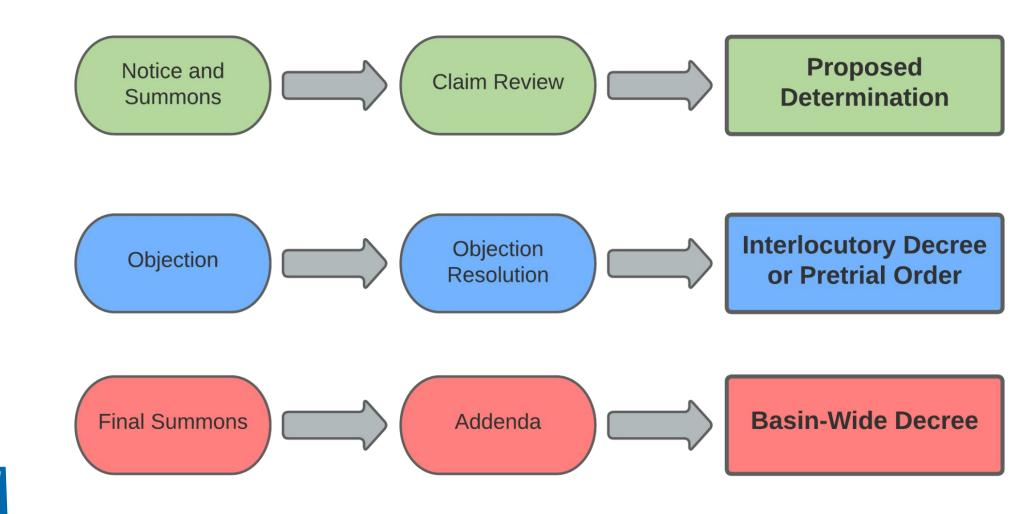








Adjudication Process and Key Deliverables



Key Deliverables

Proposed Determination

Interlocutory Decree or Pretrial Order

Basin-Wide Decree



Proposed Determinations

Proposed Determinations filed in 2022:

Parleys (57-14)

W. Big Cotton. (57-17)

E. Murray (57-20)

Sandy/Mid. (57-21)

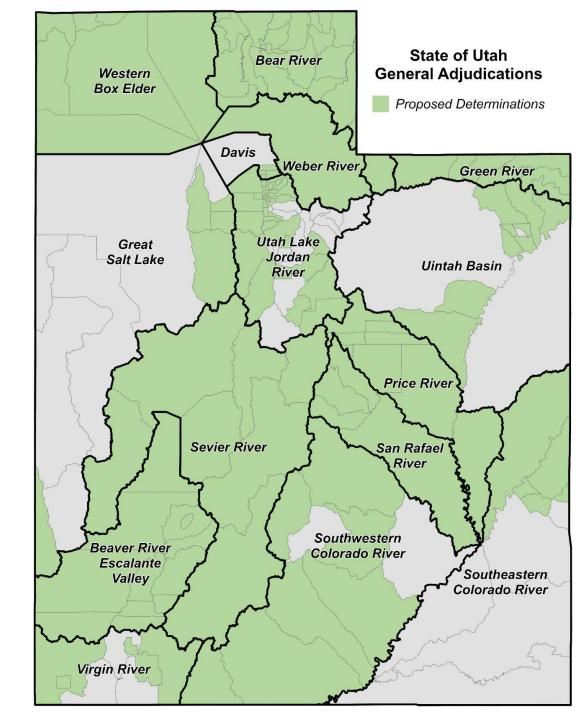
Dimple Dell (57-24)

Willow Creek (57-25)

Moab South (05-5)

A Record Year!





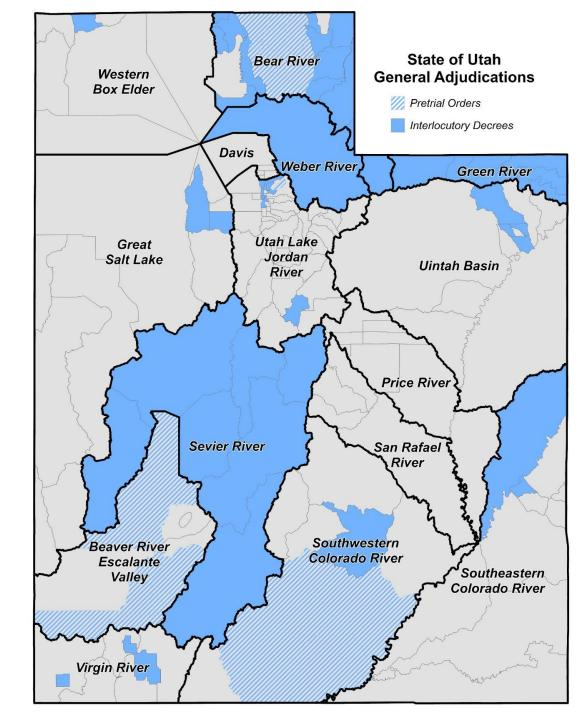
Interlocutory Decrees

Interlocutory Decrees in 2022

City Creek (57-9)

W. Big Cotton. (57-17)





Basin-Wide Decrees

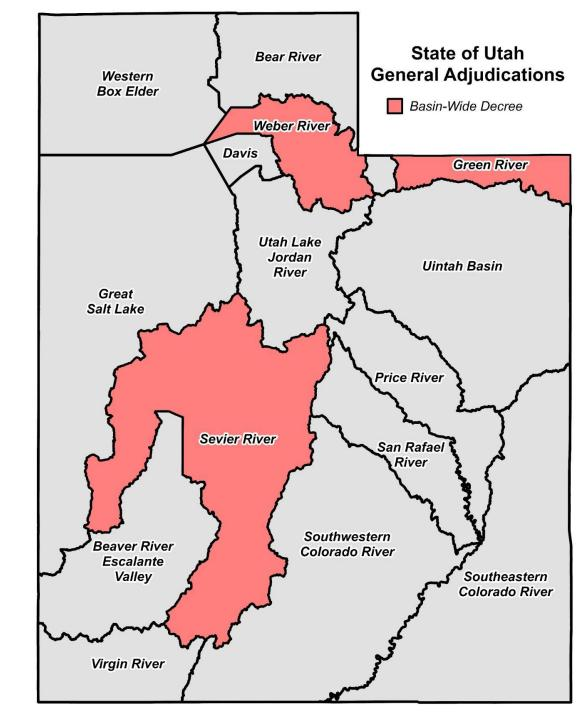
13 General Adjudications

Upper Green River 1964

2 Historical Stream Adjudications

Weber/Ogden River 1937 & 1948 Sevier River 1936



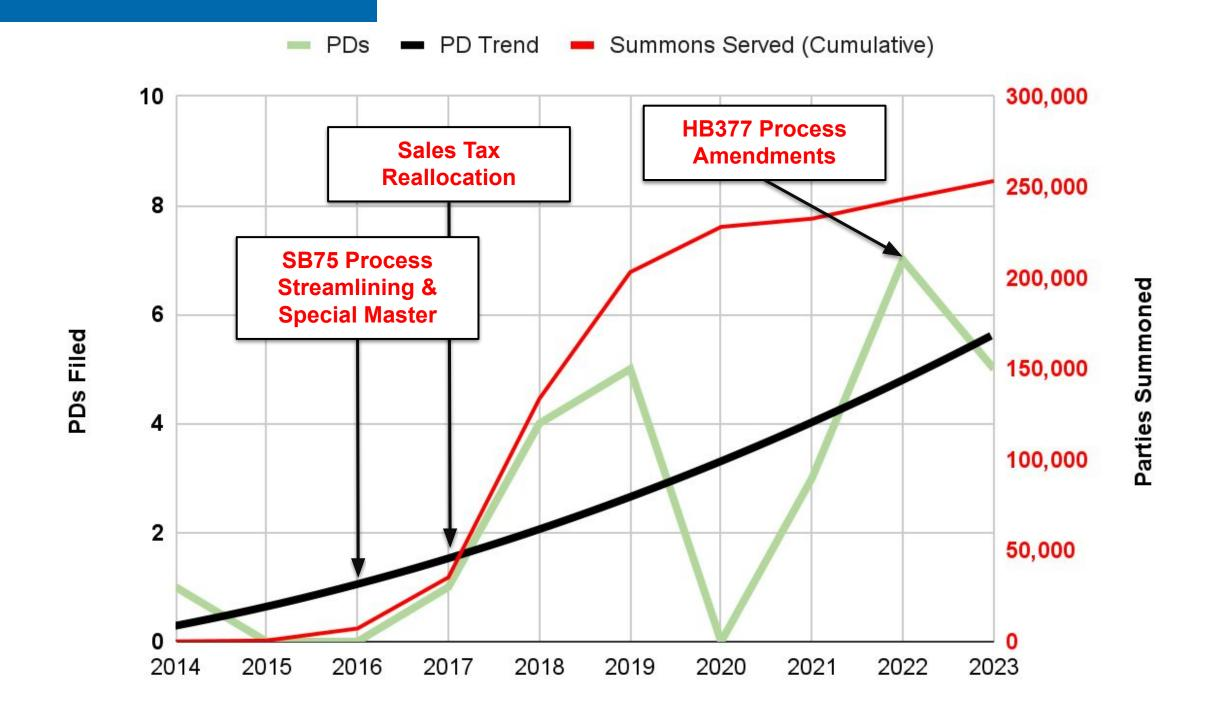


Investment in Adjudication

- Sales Tax Reapportionment
 - Expanded Adjudication Staff
 - Increased Rate of Key Deliverables
- Special Master Accelerated Objection Resolution
 - Utah Lake / Jordan River Adjudication
 - Virgin River Adjudication
- SB75 (2016); HB377(2022)
 - Adjudication Process Streamlining







Active Adjudication Areas

Fort Union (57-22)

Big Cotton. (57-18)

Little Cotton. (57-23)

Orem (55-3)

Lehi (55-4)

Am. Fork S. (55-5)

Provo S. (55-6)

Provo N. (55-7)

Provo Cyn. (55-9)

Midway (55-10)

Daniels Ck.. (55-11)

Lake Ck. (55-12)

Jordanelle (55-13)

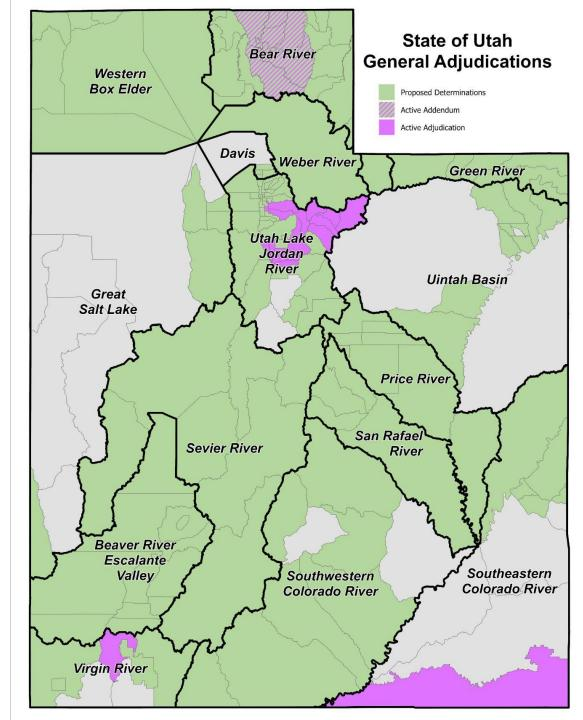
Fran./Wood. (55-14)

Ash Ck. (81-3)

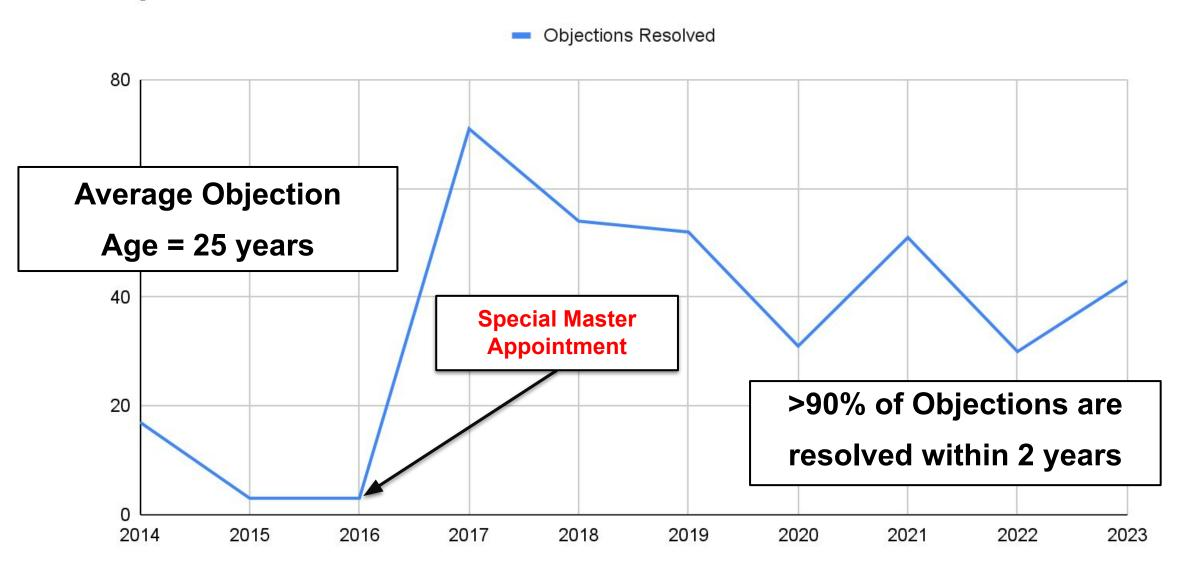
Navajo (09-1)

Bear Rv. Add. (25-A)





Special Master



So How Long Will This Take?

- Historical Adjudication: Centuries
 - Methodical, slow, cumbersome.
 - Challenging to reach the finish line.

- Current Pace: Decades
 - Incorporates increased water user participation.
 - Definite "Finish Line".





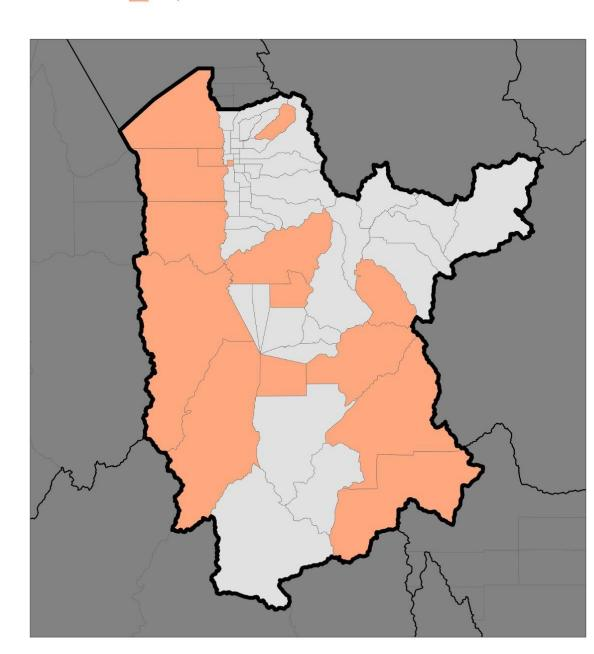
Where are we going?

- Between 1975 and 2016
 - 19 PDs filed; <u>0.46 PDs per year</u>



Utah Lake/Jordan River Adjudications

Proposed Determinations Prior to 2016



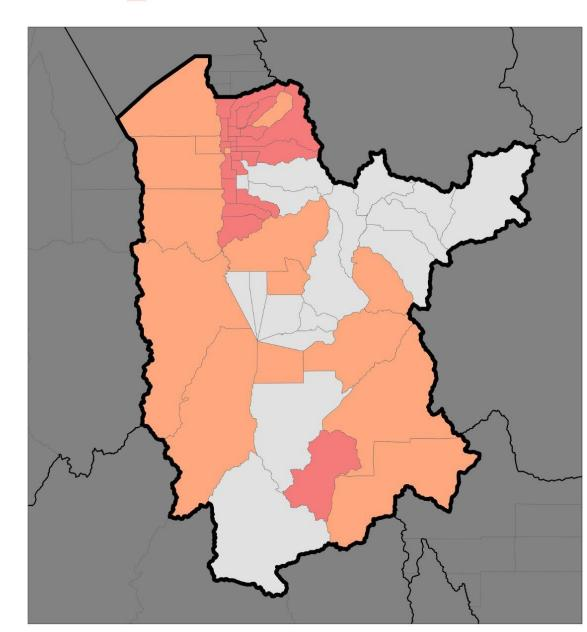
Where are we going?

- Between 1975 and 2016
 - 19 PDs filed; <u>0.46 PDs per year</u>
- Between 2016 and Today
 - 23 PDs filed; 3.3 PDs per year
 - 7x Faster



Utah Lake/Jordan River Adjudications

Proposed Determinations Prior to 2016
Proposed Determinations After 2016



Where are we going?

- Between 1975 and 2016
 - 19 PDs filed; <u>0.46 PDs per year</u>
- Between 2016 and Today
 - 23 PDs filed; 3.3 PDs per year
 - 7x Faster
- By 2030
 - Completion of the Utah Lake/Jordan
 River Adjudication

Bear River Adjudication

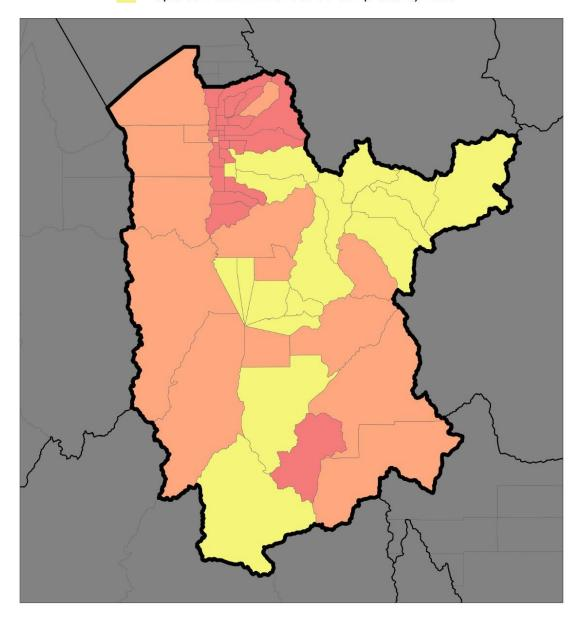
Virgin River Adjudication

Utah Lake/Jordan River Adjudications

Proposed Determinations Prior to 2016

Proposed Determinations After 2016

Proposed Determinations to be Completed by 2030



Accelerated Adjudication

- Next-Gen Water Right Network SB2 (2023)
 - \$165,000 (ongoing) Groundwater Monitoring and Investigations
 - \$5,000,000 (one-time) and \$449,000 (ongoing) Water Rights Measurement and Data Enhancements
 - \$449,000 (ongoing) Water Distribution and Measurement Automation
 - \$650,000 (ongoing) Colorado River Basin Priority Schedule
- Next-Gen Water Right Network = Accelerated Adjudication





Questions?

